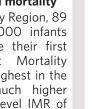
Drinking water 76.6% of all household's main

source of drinking water is classified as an improved water source. At the Union level it is lower at 69.5%.

Childhood mortality $\overline{\mathbf{i}}$ In Magway Region, 89

out of 1,000 infants die before their first birthday (Infant Mortality Rate IMR), the highest in the country, and much higher than the Union level IMR of 62.



Housing amenities

22.7% of households use electricity as their main source of energy for lighting; there are wide disparities between State/Region and urban and rural areas. At the Union level it is 32.4%.

84.9% of households use firewood as their main source of energy for cooking. At the Union level it ant is 69.2%.



2014 Myanmar Population and Housing Census

A Changing Population: **Magway Region Figures at a Glance**

May 2015

Magway Region Figures at a Glance
Denulation (Manch 2014)

Total

Male

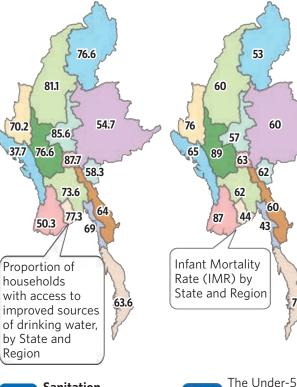
Rural

Population (March 2014) 3,917,055 1.813.974 (46.3%) Female 2,103,081 (53.7%) Sex ratio 86 males per 100 females Urban 588,031 (15%) 3,329,024 (85%) % of total population 7.6%

Population Density 87.4 persons per Km²



Department of Population, **Ministry of Immigration and Population** with technical support from UNFPA





Sanitation 68.4% of all households have

toilets that are classified as improved sanitation facilities. at the Union level the figure is 74.3%.



Mortality Rate for Magway Region is also the highest in the country, 108 out of every 1,000 children die before reaching their fifth birthday. At the Union level the figure is 72.

71

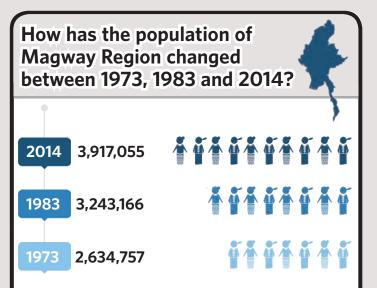
Life expectancy



person in Magway Region lives on average until the age of 60.6 years, lower than the Union life expectancy of 66.8 years.

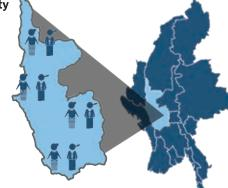


The Main Census Results can be downloaded at: www.dop.gov.mm or http://myanmar.unfpa.org/census



The population of Magway Region ranks seventh in size when compared with other States/Regions in the country.

Population density



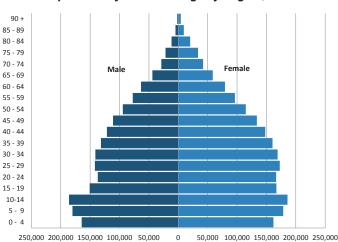
In March 2014, the population density of Magway Region was 87.4 persons per Km² higher than the Union level population density of 76 persons per Km² It ranks seventh in population density of the States/ Regions in the country.

Population composition



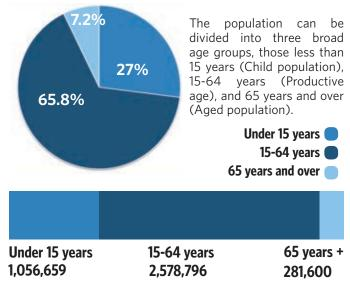
46.3% of the population are male and 53.7% are female.

Population Pyramid of Magway Region, 2014



The population pyramid for Magway Region in 2014 is potshaped; an almost similar shape to the population pyramid of the Union. This shape implies a declining proportion of children in the population and a bulge in the population aged 5-14 years.

Proportion of broad age groups in the total population



Dependency Ratio

In Magway Region the Total Dependency Ratio was 51.9 in 2014. The dependency ratio measures the pressure on the productive population. The Total Dependency Ratio is lower than at the Union Level which was 52.5 in 2014.



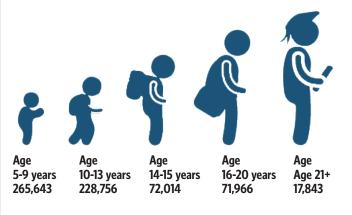
Literacy

Out of 2,753,529 people aged fifteen years and over, 2,540,124 reported that they were able to read and write. The literacy rate for Magway Region is 92.2%, higher than the Union literacy rate of 89.5%. Literacy rates are higher for males (96.5%) than females (88.9%).

School attendance



Out of a population of 3,463,963 persons aged 5 years and over living in conventional households, 656,222 are currently attending school.





Labour force participation rate

Housing conditions

71.3% of all people who are of working age (15-64) were in the labour force. The proportion of males in the labour force is higher (86.8%) than females (58.5%).

92.5% of households in Magway Region own their house.

我们的产品





预览已结束,完整报告链接和二维码如下:

https://www.yunbaogao.cn/report/index/report?reportId=5_19841

