

The Republic of the Union of Myanmar

Ministry of Communications and Information Technology



ICT Initiatives and Disaster Management in Myanmar

Nwe Ni Soe Yin Deputy Chief Engineer MCIT, Myanmar.

14-15 May 2015 Ulaanbaatar, Mongolia



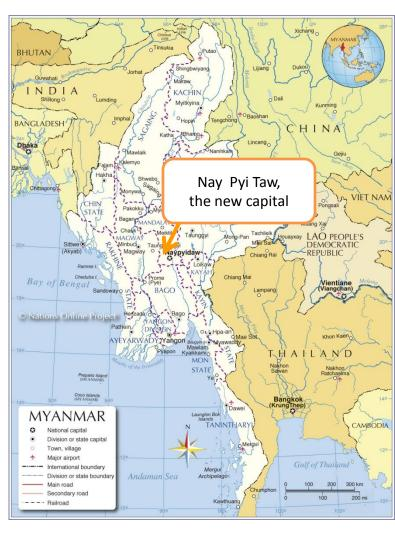


- 1. A Glance into Myanmar
- 2. Current Status of ICT Infrastructure
- 3. National ICT Policies
- 4. Disaster Management Activities

A Glance into Myanmar

Geography

- largest on the mainland in South-East Asia
- total land area: 676,577 square kilometer
- International borders:5,858 Kilometer
 - (Bangladesh, India, China, Thailand and Laos)
- total coastal line length:2,832 kilometer.



A Glance into Myanmar



- 50% of mountains and forests (mostly in northern and eastern)
- plains region (middle)
- delta and valley regions (southern)

General Information

- Population: 51 million
- Ethnic groups 135
- States & Divisions: 14
- Capital: Nay Pyi Taw
- Urban, rural ratio:
- Economy:
- Languages :
- Currency:
- Climate :

Nay Pyl Ta

30:70

Agriculture based

Myanmar

Kyats

tropical (monsoon, cool, hot)



ICT Infrastructure

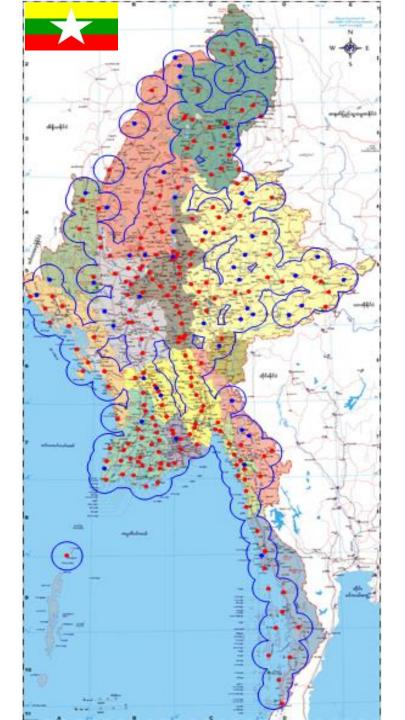
- **Tele-Density** ~ 45 % (mobile 44% , fixed 1%)
- National Transmission: Fiber Link (4400km)
 Digital Microwave Link (349 Stations)
- Overseas Communications:
- Cross Border Link (India , china , Thailand and Lao) Satellite Communication,
- Sea-Me-We(3) Submarine Cable

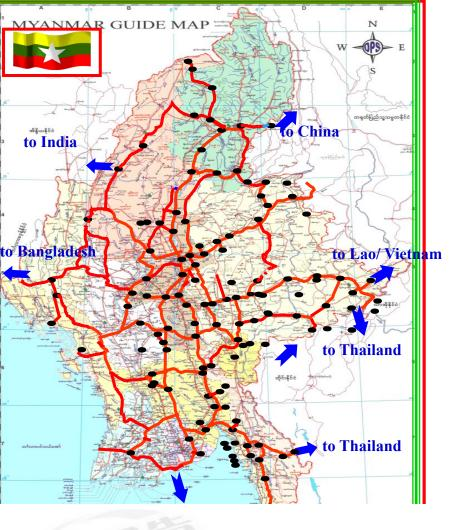
Last Mile Link:

Dedicated Link, Wireless Broad Band Access,

MPT Satellite Terminal

Mobile phone area coverage map





National Transmission

Backbone Network

- Fiber link (4400km)
- **Microwave Stations**

预览已结束, 完整报告链接和二维码如下:

https://www.yunbaogao.cn/report/index/report?reportId=5_4342

