OSPAR Commission

16 Contracting Parties

- Belgium
- Denmark
- Finland
- France
- Germany
- Iceland
- Ireland
- Luxembourg
- The Netherlands
- Norway
- Portugal
- Spain
- Sweden
- Switzerland
- The United Kingdom
- European Union

Within and outside national jurisdiction

EEZ

Extended Continental Shelf Submissions

OSPAR Subregion Boundary

13.5 million km²

OSPAR Maritime Area and Regions: Region I: Arctic Waters Region II: Greater North Sea Region III: Celtic Seas Region IV: Bay of Biscay/Iberian Coast Region V: Wider Atlantic



OSPAR Convention - 1992

Main Objectives

- Prevent and eliminate pollution
- protect the maritime area against the adverse effects of human activities
- safeguard human health and conserve marine ecosystems
- when practicable, restore marine areas

Guiding Principles

- Ecosystem Approach the overarching concept and basis for OSPAR work
- Precautionary Principle
- Polluter Pays principle
- Best Available Techniques and Best Environmental Practices

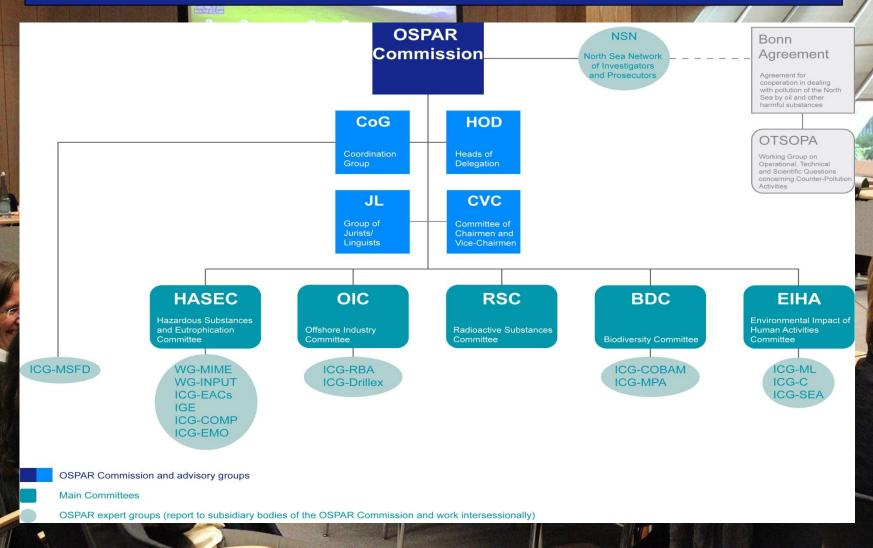


2010-2020 North East Atlantic Environment Strategy






Science meets policy – Work led by Contracting Parties




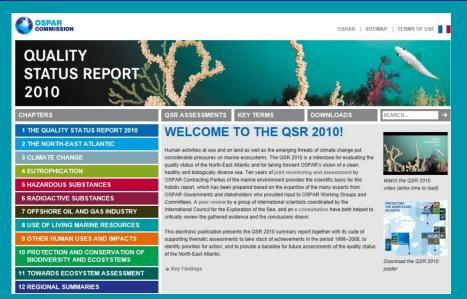




Protecting and conserving the North-East Atlantic and its resources







1993 Oslo and Paris & ICES >

North Sea Task Force in North Sea sub-regions 2000 OSPAR >

Five Regions + integral QSR 2000

2010 OSPAR >

integral QSR 2010 + web-based and underlying thematic reports

Human activities

Assessment and management:

- Fisheries (no OSPAR measures)
- Shipping (preference for IMO to take measures
- Dumping and Dredging
- Offshore renewable energy
- Oil and gas exploration
- Coastal defence and other structures
- Cables and pipelines
- Artificial reefs
- Land reclamation
- Sand and gravel extraction
- Tourism
- Mariculture
- Marine litter
- Underwater noise
- Dumped munitions
- Deep sea mineral extraction





Cumulative impacts

预览已结束, 完整报告链接和二维码如下:

https://www.yunbaogao.cn/report/index/report?reportId=5_12391

